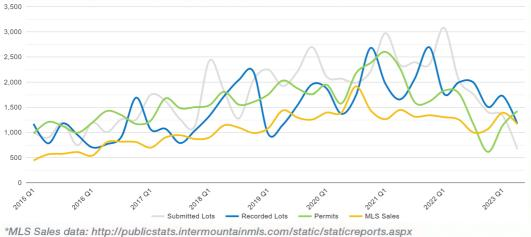


RESIDENTIAL NEW CONSTRUCTION

Approved Lots, Recorded Lots, Permits, & MLS Sales*



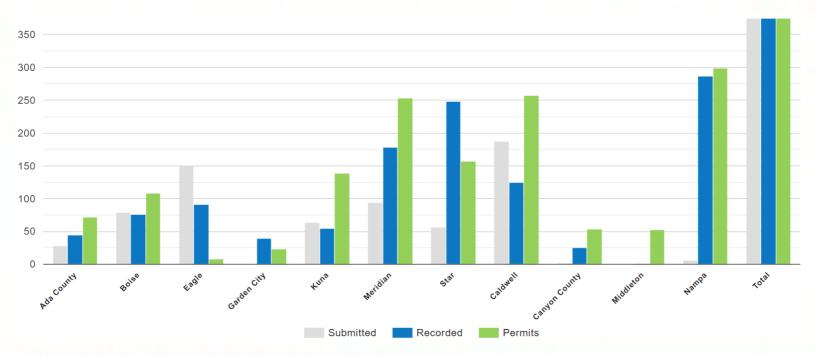
ADA COUNTY RESIDENTIAL STATISTICS

645	Submitted Final Plat Lots
1060	Recorded Subdivision Lots
1165	Building Permits
108	Recorded Surveys
6.763	Vacant Lots

CANYON COUNTY RESIDENTIAL STATISTICS

Submitted Final Plat Lots
Recorded Subdivision Lots
Building Permits
Recorded Surveys
Vacant Lots

2023, Q3 RESIDENTIAL LOTS - SUBMITTED VS. RECORDED VS. PERMITS

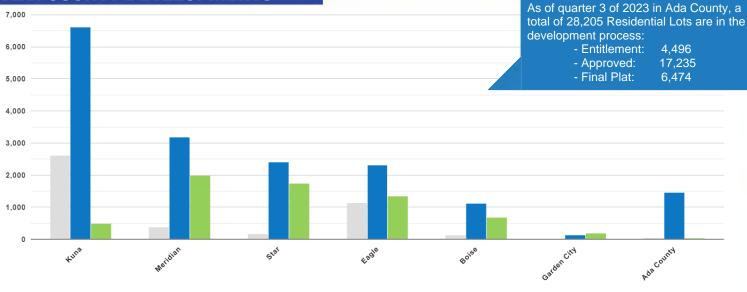


Submitted Lots data may be delayed depending on each agency's reporting process.

Start Your Free Trial Today! Go to www.landproDATA.com

landproDATA

ADA COUNTY DEVELOPMENTS

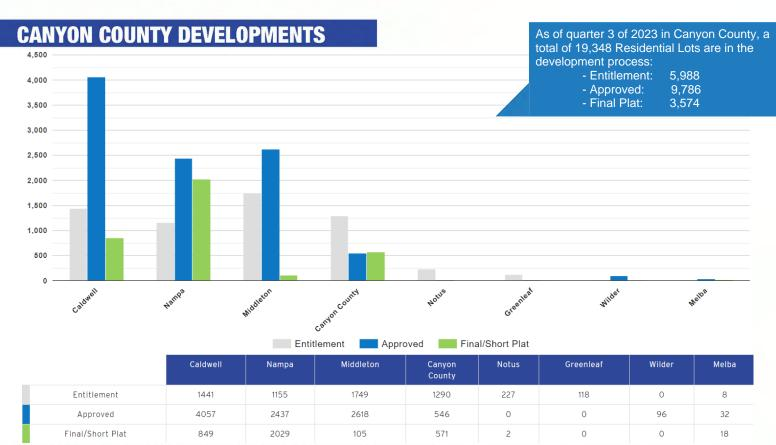


Entitlement

Approved 🛛 🗾 Final/Short Plat

	Kuna	Meridian	Star	Eagle	Boise	Garden City	Ada County
Entitlement	2627	385	167	1132	127	12	46
Approved	6623	3194	2401	2307	1128	126	1456
Final/Short Plat	485	1989	1751	1344	682	191	32

Submitted Lots data may be delayed depending on each agency's reporting process.



Submitted Lots data may be delayed depending on each agency's reporting process.

Start Your Free Trial Today! Go to www.landproDATA.com

2023 TOP BUILDERS

-				
- C	а	n	V	
	C.		Υ.	

Builder - New Residential	Permits
Corey Barton Homes, Inc.	250
Toll Bros., Inc.	92
Brighton Homes	70
Blackrock Homes LLC	49
Hunter Homes, Inc.	30
Venta Homes Inc.	29
Shalc GC, Inc.	25
TH Construction, LLC	24
Alturas Homes, LLC	22
Berkeley Building Company, Inc.	22
Others and pro DATA	552
Total	1165

Ada

Builder - New Residential	Permits
Corey Barton Homes, Inc.	201
Hubble Homes, LLC	97
Lennar Corporation	84
Hayden Homes Idaho, LLC	51
Toll Bros., Inc.	36
Zenith Homes, LLC	26
Maddyn Homes LLC	12
Sunrise Homes	10
Richmond American Homes of Idaho, Inc.	9
Alturas Homes, LLC	6
Others Others	198
Total	730

2023 TOP ENGINEER FIRMS Δda

Engineer Firm	Lots	Lots
	(Residential)	(Total)
Kimley-Horn And Associates, Inc.	258	291
Bailey Engineering, Inc.	168	195
Engineering Solutions, LLP	112	136
ESE Consultants, Inc.	101	119
Land Group, Inc. (The)	93	106
J-U-B Engineers, Inc.	84	95
CK Engineering, PC	74	90
Civil Site Works LLC	62	74
Ardurra Group, Inc. (formerly T-O	57	61
Engineers, Inc.)		
Alpha Omega Engineering, LLC	8	9
Others	43	51
Total	1060	1227

Canyon				
Engineer Firm	Lots (Residential)	Lots (Total)		
KM Engineering, LLP	107	125		
Bailey Engineering, Inc.	98	128		
Ardurra Group, Inc. (formerly T-O	79	87		
Engineers, Inc.)				
CK Engineering, PC	43	50		
Mason & Associates, Inc.	38	56		
Blaine A Womer Civil Engineering	37	43		
Rock Solid Civil LLC	34	37		
Aspen Engineers	32	36		
Kimley-Horn And Associates, Inc.	28	28		
Focus Engineering, Inc.	16	16		
Others Id	3	4		
Total	515	610		

2023 TOP SURVEYOR FIRMS Ada

Surveyor Firm	Lots
	(Residen
Land Solutions, Land Surveying and	442
Consulting, PC	
ldaho Survey Group, LLC	303

137

62

57

42

8

4

3

2

0

1060

Engineers, Inc.) J-U-B Engineers, Inc.

Land Group, Inc. (The)

KM Engineering, LLP

& A Engineers, Inc.)

Others

Total

Sawtooth Land Surveying, LLC

Ardurra Group, Inc. (formerly T-O

Compass Land Surveying, PLLC

Accurate Surveying & Mapping, P.C.

Centurion Engineers Inc. (formerly B

Canyon

Surveyor Firm	Lots	Lots
	(Residential)	(Total)
Idaho Survey Group, LLC	136	164
KM Engineering, LLP	107	125
Compass Land Surveying, PLLC	102	112
Tealey's Land Surveying	68	76
Eagle Land Surveying, LLC	53	66
Mason & Associates, Inc.	38	56
Ardurra Group, Inc. (formerly T-O	11	11
Engineers, Inc.)		
Others 2000024	0	0
Total	515	610

	Lots	Surveyor Fir
ntial)	(Total)	
	519	ldaho Survey
		KM Engineer
	344	Compass Lar

160

74

61

46

9

5

3 2

4

1227

landproDATA

A CRITICAL TOOL FOR EVERY FIELD. EVERY ROLE.

FEATURED landproDATA LAYERS: Preliminary Plats, Subdivisions, Wells Building Permits, Surveys, Zoning, Sewer Master Plans,Comp Plans Flood Hazard Areas, Traffic Counts

ENGINEERS & PLANNERS

- Access 200+ layers of information
- Export line data to AutoCAD[™] or Google Earth[™]
- Import custom SHP or SDF data into a map session
- Communicate submittals to colleagues
- Manage project files and receive notice of related events
- Collaborate using map bookmarks and shared uploads

SURVEYORS

- One-click Survey Report of all surveys and plats around a property
- Export line data to AutoCAD[™] or Google Earth[™]
- Explore topography and terrain of a worksite before leaving the office
- Access data and documents in the field using your customized Dashboard
- Research detailed parcel history and current data

MUNCIPALITY PLANS

- Use our mapping tools to produce customized professional presentations in less time.
- Receive a snapshot of zoning, obstacles, surrounding developments, boundaries, flood plains, hydro lines and more.
- Search and access data on our interactive customizable map interface.
- Bring reality to your projects with map and aerial imagery.

BUILDERS & DEVELOPERS

- Track project submittals.
- Coordinate with your engineers, planners, and surveyors.
- Answer critical questions:
 - What land is available?
 - What new developments are in the pipeline?
 - Where are vacant lots?

REAL ESTATE PROFESSIONALS

- Search parcels to obtain up-to-date, detailed parcel reports, plat documents, zoning information, nearby schools and assessor valuation history for a piece of property.
- View current and historical MLS Listings for a selected area.
- Print a detailed Property Information Book for listing packages.
- View all owner changes and MLS Listings in a given area.
- Investigate land for future development and identify the owner.
- Identify all vacant lots in the Treasure Valley and who owns them

"I rely on landproDATA for quick access to relevant information on a weekly, if not daily, basis."

- Matthew, Developer

CALL TODAY! 208-939-1956

SEE HOW YOU CAN SAVE TIME, BECOME MORE EFFICIENT, RESEARCH MORE EFFECTIVELY, AND OUTSMART THE COMPETITION!

landproDATA • 1119 East State Street • Eagle, Idaho • 208-939-1956